

High Performance LiDAR Sensors for KINEMATIC Laser Scanning

VUX-1HA (High Accuracy) Typical Applications



- indoor and outdoor laser mapping
- tunnel profile measurements
- railway applications like clearance analysis, etc.

VUX-1UAV Typical Applications

- topography in open-cast mining
- aariculture and forestry
- terrain and canyon mapping
- corridor mapping

ULS

VUX-1LR (Long Range) **Typical Applications**



- corridor mapping: power line, railway track and pipeline inspection
- surveying of urban environments
- archeology and cultural heritage documentation





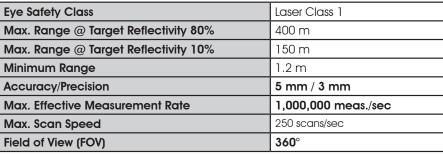


at a glance

RIEGL VUX®-1HA


- compact, rugged and very lightweight **H**igh **A**ccuracy LiDAR sensor
- easily mountable to whatsoever type of moving platform
- Laser Pulse Repetition Rate PRR > 1 MHz, high accuracy 5 mm

Eye Safety Class	Laser Class 1
Max. Range @ Target Reflectivity 80%	400 m
Max. Range @ Target Reflectivity 10%	150 m
Minimum Range	1.2 m
Accuracy/Precision	5 mm / 3 mm
Accuracy/Precision Max. Effective Measurement Rate	5 mm / 3 mm 1,000,000 meas./sec
,	<u> </u>





RIEGL VUX®-1HA scan data transportation infrastructure mapping at highway speed



RIEGL VUX®-1UAV scan data, powerline inspection



RIEGL VUX®-1LR scan data urban area

RIEGL VUX®-1UAV

- compact, rugged and very lightweight LiDAR sensor for UAV integration
- easily mountable to professional UAS/UAV/RPAS, etc.
- fully integrated system solution RIEGL VUX-SYS and RiCOPTER available


Eye Safety Class	Laser Class 1
Max. Range @ Target Reflectivity 60%	920 m
Max. Range @ Target Reflectivity 20%	550 m
Minimum Range	3 m
Accuracy/Precision	10 mm / 5 mm
Max. Effective Measurement Rate	500,000 meas./sec
Max. Scan Speed	200 scans/sec
Field of View (FOV)	330°
Max. Operating Flight Altitude AGL	350 m / 1,150 ft

RIEGL VUX®-1LR



- compact, rugged and very lightweight Long Range LiDAR sensor
- ideally suited for airborne surveying from helicopters
- fully integrated system solution RIEGL VP-1 Helipod available for user-friendly mounting to helicopters

Eye Safety Class	Laser Class 1
Max. Range @ Target Reflectivity 60%	1,350 m
Max. Range @ Target Reflectivity 20%	820 m
Minimum Range	5 m
Accuracy/Precision	15 mm / 10 mm
Max. Effective Measurement Rate	750,000 meas./sec
Max. Scan Speed	200 scans/sec
Field of View (FOV)	330°
Max. Operating Flight Altitude AGL	530 m / 1,740 ft



lightweight

Further Information









RIEGL Laser Measurement Systems GmbH assumes no responsibility or liability what so ever regarding the correctness, appropriateness, completeness, up-to-dateness, and quality content and for the accuracy of the depicted objects respectively. All rights reserved. © Copyright RIEGL Laser Measurement Systems GmbH, Horn, Austria



